

# 1909 Z009

Celebrating 100 Years of the Feather River Route



www.wplives.org

Celebrating 25 Years of Presenting & Preserving the legacy of the Western Pacific Railroad.

# Western Pacific Railroad Oroville Dam Line Change



## State of California Division of Water Resources

#### RTD-102

STATE OF CALIFORNIA
DEPARTMENT OF PUBLIC WORKS
DIVISION OF WATER RESOURCES

GOODWIN J. KNIGHT, Governor FRANK B. DURKEE, Director of Public Works A. D. EDMONSTON, State Engineer

#### PROGRAM

FOR

FINANCING AND CONSTRUCTING THE FEATHER RIVER PROJECT

AS THE

INITIAL UNIT OF THE CALIFORNIA WATER PLAN



FEBRUARY 1955

#### Diversion of Water from the Feather River

The left

STATE OF CALIFORNIA THE RESOURCES AGENCY -DEPARTMENT OF WATER RESOURCES

AGREEMENT ON DIVERSION OF WATER FROM THE FEATHER RIVER

632:520 FRF

THIS AGREEMENT, made and entered into this 28th day of

May
, 1971, by and between the State of California,
acting by and through the Department of Water Resources, hereinafter
called "State"; and Plumas Mutual Water Company, hereinafter referred
to as "Water User":

WITNESSETH, that:

WHEREAS, the State has constructed Oroville Dam and Thermalito
Diversion Dam, Forebay and Afterbay, features of the State Water
Project, which will modify the regimen of the Feather River; and
WHEREAS, the Water User has the right to divert water of
the Feather River pursuant to rights which are prior in time and
superior to the water rights of State: and

#### Ground Breaking ceremonies June 1st 1957



#### Surveying for the new track alignment















#### Checking Archeological Sites

The Archeology

of the

WESTERN PACIFIC RAILROAD RELOCATION

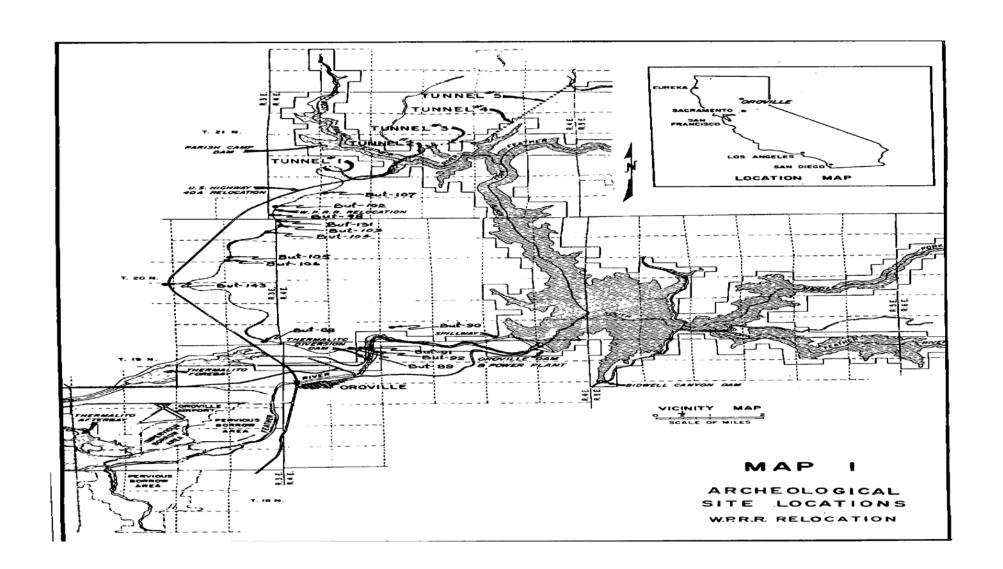
Oroville Project

Butte County, California

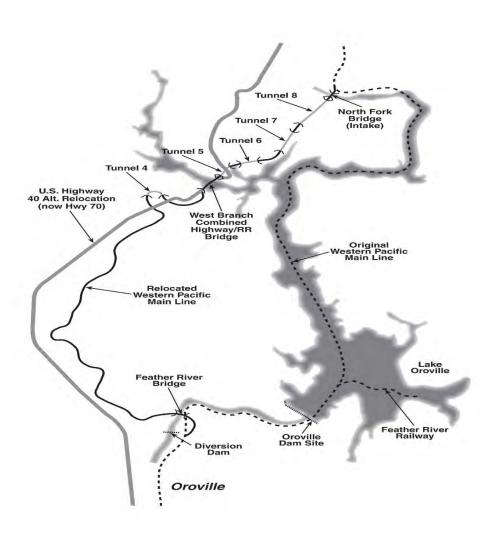
b y

W.H. Olsen and F.A. Riddell

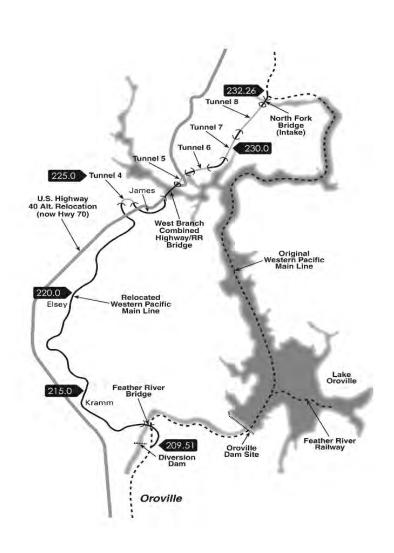
#### Archeological Sites Locations



#### Map of Line Relocation



#### Mile Posts New Alinement



#### South End Line Change



#### Line Construction










### Old Mainline still in operation










#### More Construction

























#### James








#### Using the new alignment Nov. 1962




















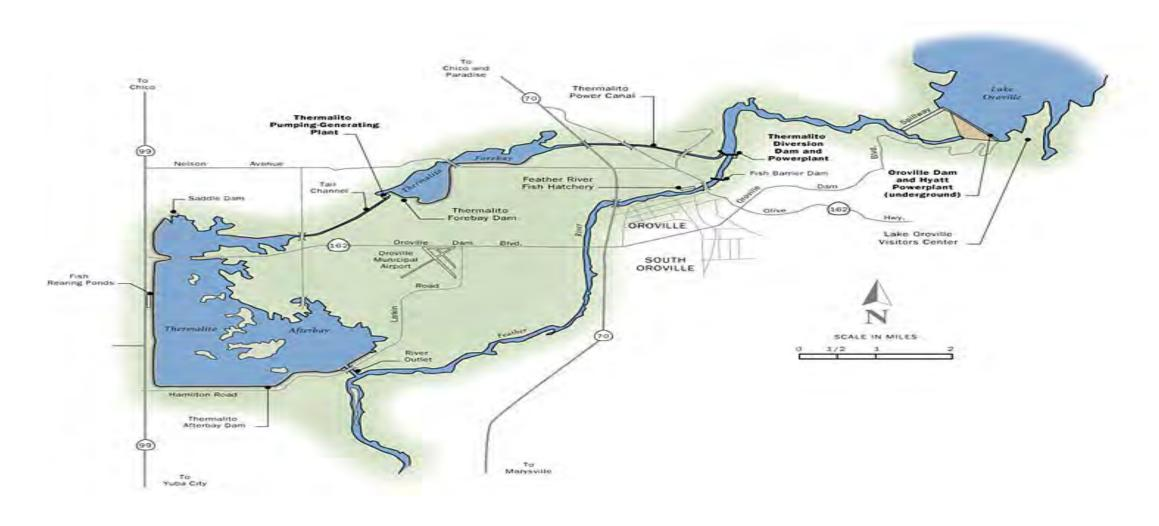








## Oroville Dam area today Dam and Downstream Power Plant



### Oroville Dam Today



#### **CREDITS**

- FRRS Archives Ken Meeker Collection
- WP MILEPOST
- Mike Mucklin
- Frank Brehm
- Eugene Vicknair
- State of California, Water Resources WEB Pages
- Google Maps